PLANT COMMUNITIES OF AL TA'AKR MOUNTAIN AND EL SOHOL AREAS,IBB GOVERNORATE, REPUBLIC OF YEMEN

MAREI, A. HAMED

AL AZHAR UNIVERSITY, FACULTY OF SCIENCE, BOTANY AND MICROBIOLOGY DEPARTMENT

ABSTRACT

El Sohol area is lie north of Ibb city and Al Ta'akr mountain of Ibb with altitude 3000 m above sea level and lie south of Ibb city. This study is a phytosociological comparison between two areas which differ from each other in topography: A total of 111 species belonging to 51 families of were recorded in 29 sites of the studied area. Family Asteraceae was the most abundant family, comprising 12 species. The families Acanthaceae and Euphorbiaceae represented by 6 species, each Lamiaceae represented by 5 species and Mimosaceae. Moraceae and Poaceae were represented by 4 species.

The plant life form of the studied area showed that the highest recorded life form was for Phanerophytes constituted species representing 37% of the total species followed by the chaemophytes with 28 species representing 25 %. Therophytes with 26 species representing 23%. Cryptophytes with 13 species representing 11% and Hemicryptophytes with only 2 species representing 1.8% of total species of the work. From AlTa'akrmountain we can summarize the following: Community in plateau dominated by Pennisetum setaceum,near plateau was dominated by Rosa abyssinica in medium and high slopes, also very steep slopes were dominated by Hypericum revolutum, Wadi El Ganat communityArundo donaxwas dominated by in wadi bed, Ziziphus spina-christi dominated in the terraces, Acacia melifera and Acacia etbaica dominated in slopes.In Najed El El Bard,Ziziphus spina-christi dominated in wadi bed, Acacia asak dominated in the terraces of wadi,Acacia etbaica dominated in low slopes of wadi, and Acacia melifera dominated in medium slope of wadi.In El Gabal El Akhader .Ormocarpum dhofarense dominated the low slopes Euphorbia inarticulate dominated in medium slope and plateau of mountain,whileCynodon dactylon high slopes. DECORANA was used to clarify relations among environmental factors and plant distribution. ANOVA was used to detect the most significant factors affecting species distribution. Moisture soilcontent andcalcium content were the most significant factors in determining different ecological groups with P value = 000, followed by chlorides with P value = 0.003 and organic carbon with P value = 0.014.

INTRODUCTION

It is to be mentioned that Ibb governorate is the greenest region of the Republic of Yemen and is known for its heavy rainfall, water springs and basins. It is also famous for growing coffee, incense trees, sugar cane and many important crops. Beside the most famous Wadies in Ibb e.g(Wadi Bana and Wadi Al-Door) there are also high mountains e.g (Sumarah and AlTa'akr) which makes it such an interesting research point. Ibb governorate has an area of 5253 km2 with 20 districts. Aglan (2008). Several authors write on the flora of Ibb and described species according to elevation but they not give any information about vegetation cover and communities(Forsskål, 1775). (Lavranos, 1971a, b, c).(Wood, 1997).(Miller and Cope, 1996).Al-Khulaidi & Pole (1989). AndAl-Hubaishi and Mueller (1984). Aglan, (2008) surveyed the flora of Ibb governorate by visiting different localities representing various topographical features of the governorate and collected 416 species belong to 294 genera and 95 plant families . Ibb governorate lacks plant communities studies . Recently, Marei , et al. (2016) studied plant communities of Badan mountain of Ibb governorate using modern programs for analysis and described the plant communities in Badan mountain.

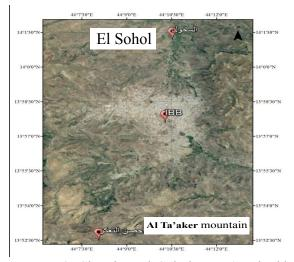
The present the work is comparative study of the plant communities of AlTa'akrmountain and El Sohol area of Ibb governorate according to their ecology and vegetation analysis and interrelated edaphic factors.

THE STUDY AREA

Ibb governorate is called the green province and it belongs to fourtopographical units of the Republic of Yemen. These units are westernmountains, medium altitude of western mountains, high altitude mountainsand highland plains. Ibb governorate consists of twenty districts. These districts extend between (long. 43 o. (Map 1) the study area of the present work including El Sohol area which lie at north from Ibb city and AlTa'akr mountain (3000 m above sea level.) at south of Ibb city (Map 2). Climatic data of Ibb governorate were obtained as (Statistical year book, 2001-2004). Temperature of Ibb averages between 27.9 °C in January and 33 °C in June which represents a limited variability and a moderate temperature along the year. High vegetation density of the area is due to the high precipitation rate. No precipitation was recorded in January, while from October to February precipitation have been recorded. The maximum precipitation rate was recorded in June with 287.5 mm.Records of wind speed showed the highest speed in December with 5.2 knot/s and the lowest in January with 3.4 knot/ s. The highest relative humidity records were in August with 69.75%, while the lowest was in March with 47.25%.



Map 1. Administrative map of Yemen showing different governorates of Yemen Republic.



Map 2. Showing El Sohol area (north Ibb city) and Al Ta'aker mountain (south Ibb city).

MATERIALS AND METHODS

Twenty nine sites were selected to represent the vegetation of AlTa'akrmountain and El Sohol area, sites from 1 to8 were located from 2400 to 3100 m above sea level. Elevation of AlTa'akrrmountain, El Sohol area (elevation from 1800 to 2100m above sea level) included the following A: Wadi El Ganat slopes, terraces and wadi bed sites from 9 to to 14, B: Najed El Bard sites from 15 to 24 and C: El Gabal El Akhdar sites from 25 to 29. These sites were subjectively chosen at locations where either dense vegetation or change in species composition was encountered. For each stand, three soil samples were collected at a depth of 5-30 cm. These samples were then pooled together to form one composite sample. Part of the soil sample was used to determine the soil moisture content after Piper (1950). The rest of the soil sample was air-dried, sieved through 2mm mesh and stored at room temperature for further analyses. Electrical conductivity (EC) and pH were determined in the filtrate of 1:5 soil / distilled water (w/v) extract. Organic carbon (O.C.) was measured according to the method of Piper (1950). Carbonates and chlorides were determined using the method described by Jackson (1967). Calcium and magnesium were determined according to the procedure of Richards (1954). Vegetation of ten quadrates (10×10 m) in each stand was investigated. Floristic composition of the 29 sites were recorded. All plant species existing in each stand were listed after complete identification according to Täckholm (1974), Wood (1997) and Boulos (1999-2009). Voucher herbarium specimens were prepared and kept in the herbarium of the Department of Biology, Faculty of Science, Ibb University. According to Shukla and Chandel (1989) Density (D), percentage of frequency (F), abundance (A), cover (C), relative density (RD), relative frequency (RF), relative abundance (RA), relative cover (RC) and importance value (IV) were calculated for each species in each stand. Data management was performed using PC-ORD ver. 5 (McCune and Mefford, 1999) to run TWINSPAN and DECORANA. (ter Braak, 1988). Analysis of variance (ANOVA) using SPSS ver. 22 (Santoso, 2014) was used to test the most significant soil factors affecting the classification of samples.

PLANT COMMUNITIES OF AL TA'AKR MOUNTAIN AND EL SOHOL AREAS,IBB 3 RESULTS life form of the studied area showed that the

A total of 111 species belonging to 51 families were recorded in 29 site of the studied area Family Asteraceae was the most abundant family comprising 12species. The families of Acanthaceae and Euphorbiaceae were represented by 6 species Lamiaceae and Mimosaceae representing by 5 species. Moraceae and Poaceae was represent by4species. The plant

life form of the studied area showed that the highest life form recorded was Phanerophytes comprising 37 % of the total species followed by the Chaemophytes with 28 species (representing 25 % of total species). Therophytes with 26 species representing 23%, Cryptophytes with 13 species representing 11 % and Hemicryptophytes with only 2 species representing 1.8 % of total species of the work (Table 1).

Table 1:Plant species recorded in Ibb (Al Ta'akr mountain and El Sohol) P = Present. m= meter elevation above sea level.

			Ib	b	
Family	Species	Life form	Al Ta'akr mountain 3000 m	AlSohol 1900 m	Abbreviation in TWINSPAN
	Barleria trispinosa (Forssk.) Vahl.	Phanerophyte.		Р	Bartri
	<i>Blepharis ciliaris</i> (L.) B.L. Burtt.	Hemicryptophyte.		Р	Blecil
Acanthaceae	Hypoestes forskalii (Vahl.) R. Br.	Chamaephyte.		Р	Hypfor
	Justicia flava (Vahl.) Vahl.	Chamaephyte.		Р	Jusfla
	Ruellia patula Jacq.	Hemicryptophyte	Р	Р	Ruepat
	<i>Acanthus arboreus</i> Forssk.	Phanerophyte.	Р	Р	Acaarb
Actinopteridaceae	Adiantum capillus- veneris L.	Cryptophyte	Р		Adicap
Agavaceae	Agave sisalana Perr.	Phanerophyte.		Р	Agasis
Aloeaceae	Aloe inermis Forssk.	Cryptophyte		Р	Aloine
1	<i>Aerva javanica</i> (Burm. F.) Juss. ex Schult.	Chamaephyte.		Р	Aerjav
.Amaranthaceae	Amaranthus lividus L Alternanthera pungens Kunth.	Therophyte. Therophyte.	Р	P P	Amaliv
Apiaceae	Ferula communis L.	Chamaephyte.	Р		Fer com
Apocynaceae	Adenium obesum (Forssk.) Roem. & Schult.	Phanerophyte	Р Р	Р	Adeobe
	<i>Caralluma cicatricosa</i> (Deflers) N. E. Br.	Chamaephyte.		Р	Carcic
Asclepiadaceae	<i>Ceropegia rupicola</i> Defl.	Chamaephyte.		Р	Cerrup
	<i>Kanahia laniflora</i> (Forssk.) R. Br.	Phanerophyte.		Р	Kanlan
Asparagaceae	Asparagus falcatus L.	Phanerophyte.	Р	Р	Aspfal
Asphodelaceae	<i>Kniphofia sumarae</i> Deflers	Cryptophyte.	Р		Kni sum
	<i>Echinops spinosissimus</i> Turra	Chamaephyte.	Р		Echspi
Asteraceace	<i>Kleinia anteuphorbium</i> (L.) DC	Chamaephyte.		Р	Kleant
	Osteospermum vaillantii (Decne.) T. Norlindh	Therophyte	Р	Р	Ost vai
	Senecio hadiensis	Phanerophyte.	Р	Р	Senhad

	Tagetes minuta L.	Therophyte		Р	Tagmin
	<i>Xanthium strumarium</i> L.	Therophyte	Р	Р	Xanstr
	Sonchus oleraceus L.	Therophyte	Р		Sonole
	<i>Pluchea dioscoridis</i> (L.) DC.	Phanerophyte.		Р	Pludio
	<i>Centaurea pseudosinaica</i> Czerep.	Chamaephyte.		Р	Cenpse
	<i>Centaurothamnus</i> <i>maximus</i> (Forssk.) Wagenitz & Dittrich	Phanerophyte.	Р		Cenmax
	<i>Psiadia punctulata</i> (DC.) Vatk <i>Flaveria trinervia</i> (Spreng.) Mohr.	Phanerophyte. Therophyte	P P	Р	<i>Psipun</i> Fla tri
	Heliotropium europaeum L.	Therophyte		Р	Heleur
Boraginaceae	<i>Trichodesma</i> <i>ehrenbergii</i> Schweinf. ex Boiss.	Therophyte	Р		Triehr
Burseraceae	Commiphora habessinica (Berg.) Engl.	Phanerophyte.		Р	Com hab
Cactaceae	<i>Opuntia ficus-indica</i> (L.) Miller	Phanerophyte.		Р	Opu fic
	Ceratonia siliqua L.	Phanerophyte.		Р	Cersil
Caeslpinaceae	Senna italica Miller	Chamaephyte.		Р	Sen ita
	Senna occidentalis (L.) Link	Therophyte			Sen occ
Campanulaceae	<i>Campanula edulis</i> Forssk.	Chamaephyte.		Р	Cam edu
Capparaceae	<i>Cadaba farinose</i> Forssk.	Phanerophyte.		Р	Cad far
Chenopodiaceae	Chenopodium murale L.	Therophyte.		Р	Che mur
	Convolvulus arvensis L.	Chamaephyte.		Р	Conarv
Convolvulaceae	Seddera arabica (Forssk.) Choisy.	Phanerophyte	Р		Sed ara
	<i>Ipomoea purpurea</i> (L.) Roth.	Therophyte		Р	Ipo pur
Caryophyllaceae	<i>Spergularia rubra</i> (L.) J&C. Prosl.	Therophyte	Р		Spe rub
Cyperaceae	Cyperus rotundus L.	Cryptophye		Р	Cyprot
Dipsacaceae	Scabiosa columbaria L.	Chamaephyte.	Р		Scacol
Dracaenaceae	Sansevieria ehrenbergii Schweinf. ex Baker.	Cryptophyte.	Р	Р	San ehr

	Euphorbia ammak Schweinf.	Phanerophyte		Р	Eup amm
Eucharthianana	<i>Euphorbia cactus</i> Ehrenb. ex Boiss.	Phanerophyte		Р	Eupcac
Euphorblaceae	Euphorbia hirta L.	Therophyte.	Р		Euphir
Euphorbiaceae Fabaceae Geraniaceae Lamiaceae Malvaceae Mimosaceae Moraceae	Euphorbia peplus L.	Therophyte		Р	Еиррер
	<i>Euphorbia inarticulate</i> Schweinf	Phanerophyte		Р	Eupina
	Jatropha curcas L.	Phanerophyte		Р	Jatcur
	<i>Indigofera spinosa</i> Forssk.	Chanerophyte.		Р	Indspi
Fabaceae	Indigofera hochstetteri Bak.	Therophyte.		Р	Indhoc
Tabaccac	<i>Ormocarpum</i> <i>dhofarense</i> Hillcoat & Gillett	Phanerophyte	Р	Р	Ormdho
	<i>Cadia purpurea</i> (Picc.) Ait.	Phanerophyte		Р	Cadpur
Geraniaceae	<i>Geranium arabicum</i> Forssk.	Chamaephyte.	Р	P P <td< td=""><td>Gerara</td></td<>	Gerara
	<i>Geranium biuncinatim</i> Kokwaro	Therophyte.	Р		Gerbiu
Hypericaceae	<i>Hypericum revolutum</i> Vahl.	Phanerophyte	Р		Hyp rev
Lamiaceae	<i>Thymus laevigatus</i> Vahl.	Chamaephyte.	Р	Р	Thy lae
	<i>Plectranthus barbatus</i> Andr.	Chamaephyte.	Р	Р	Plebar
	<i>Mentha longifolia</i> (L.) L.	Chamaephyte.	Р	Р	Menlon
	Mentha Piperia L.	Chamaephyte.	Р		Men pip
	Morrubium vulgare L .	Chamaephyte.	Р		Mor vul
	<i>Abutilon fruticosum</i> Guill. & Perr.	Phanerophyte.		Р	Abu fru
Malvaceae	Hibiscus deflersii Schweinf. ex Cufod.	Phanerophyte		Р	Hibdef
	Hibiscus trionum L.	Therophyte	Р		Hibtri
	Malva parviflora L.	Therophyte.		<u> </u>	Malpar
	Acacia asak (Forssk.) Willd.	Phanerophyte Phanerophyte		Р	Aca asa
Mimosaceae	<i>Acacia etbaica</i> Schweinf.	Phanerophyte		Р	Acaetb
	Acacia mellifera (Vahl.) Benth	Phanerophyte		Р	Acamel
	Acacia origena Asfaw	Phanerophyte		P Eu P Ja P Ja	Aca ori
Moraceae	Dorstenia foetida (Forssk.) Schweinf.	Chamaephyte.		Р	Dor foe
moraceae	<i>Ficus populifolia</i> Vahl.	Phanerophyte			Ficfoe
	<i>Ficus cordata</i> Thunb.	Phanerophyte		-	Fic car
Nyctaginaceae	<i>Mirabilis jalapa</i> L.	Chamaephyte	Р	P H P	Mirjal
	Commicarpus	Chamaephyte.		P	Com gra

6

	grandiflorus (A. Rich.) Standl.				
Oleaceae	Jasminum grandiflorum L.	Phanerophyte.		Р	Jas gra
Orchidaceae	Holothrix arachnoidea (A. Rich.) Reichb. f.	Cryptophyte.	Р		Hol ara
Orobanchaceae	<i>Cistanche phelypaea</i> (L.) Cout.	Cryptophyte.		Р	Cisphe
	Orobanche ramose L.	Cryptophyte.	Р		Oro ram
Oxalidaceae	Oxalis corniculata L.	Chamaephyte.	Р	Р	Oxacor
Papaveraceae	Argemone mexicana L.	Chamaephyte.		Р	Arg mex
	Arundo donax L.	Cryptophyte		Р	Aru don
D	<i>Cynodon dactylon</i> (L.) Pers	Cryptophyte	Р	Р	Cyndac
Poaceae	<i>Pennisetum setaceum</i> (Forssk .) Chiov .	Cryptophyte	Р	Р	Penvil
	Hopochne vulgareL.	Cryptophyte	Р		Hop vul
	<i>Emex spinosa</i> (L.) Campd.	Therophyte.	Р		Eme spi
Polygonaceae	Rumex nervosus Vahl.	Phanerophyte	Р	Р	Rum ner
	<i>Persicaria salicifolia</i> (Willd.) S. F. Gray	Chamaephyte.	Р		Per sal
Portulacaceae	Portulaca oleracea L.	Therophyte.		Р	Porole
Primulaceae	Anagallis arvensis L.	Therophyte.	Р		Ana arv
Resedaceae	<i>Caylusea hexagyna</i> (Forssk.) M. L. Green	Chamaephyte.	Р		Cayhex
	Ochradenus baccata Del.	Phanerophyte		Р	Ochbac
Rhamnaceae	Ziziphus spina-christi (L.) Willd.	Phanerophyte		Р	Zizspi
Rosaceae	<i>Rosa abyssinica</i> Lindley	Phanerophyte	Р		Ros aby
Sapindaceae	Dodonaea viscosa (L.) Jacq.	Phanerophyte		Р	Dod vis
Scrophulariaceae	<i>Kickxia elatine</i> (L.) Dum.	Therophyte.	Р		Kicela
Selaginellaceae	Selaginella yemensis (Swartz) Spring	Cryptophyte	Р		Sel yem
	<i>Solanum glabratum</i> Dunal.	Phanerophyte	Р	Р	Solgla
Solanaceae	Solanum incanum L. var. incanum	Phanerophyte	Р	Р	Solinc
	Solanum nigrum L.	Therophyte.	Р	Р	Solnig
	<i>Withania somnifera</i> (L.) Duna	Chamaephyte.		Р	Wit som
X 7 1	Datura innoxia Mill	Therophyte		Р	Dat inn
Verbenaceae	Lantana camara L.	Phanerophyte	Р	Р	Lancam
Vitaceae	<i>Cissus quadrangularis</i> L.	Phanerophyte.		Р	Cisqua
	Cissus rotundifolia (Forssk.) Vahl.	Phanerophyte.		Р	Cisrot
Zygophyllaceae	Tribulus terrestris L.	Therophyte.		Р	Tri ter

PLANT COMMUNITIES OF AL TA'AKR MOUNTAIN AND EL SOHOL AREAS, IBB

The analysis of the vegetation was carried out using 29 sites distributed in the two studied areas as the follows Al-Ta'akrmountain (sites from 1 to 8) from the top to bottom of the slope, El Sohol area included the following : A - Wadi ElGanat slopes, terraces and wadi bed sites from 9 to to 14, B- Najed ElBard sites from 15 to 24 and C- ElGabal ElAkhdar sites from 25 to 29.

AlTa'akr Mountain

From Al-Ta'akrmountain data can summarize the following:

Community of the plateauwas dominated by *Pennisetum setaceum*, Communities of the near plateau was dominated by *Rosa abyssinica*. Communities of medium and high slopes also steep slopes were dominated by *Hypericum revolutum*.

El Sohol area(sites from 9 to 29) included the following:

A - Wadi El Ganat

From wadi El Ganat survey the following could be found

Communities dominated in wadi bed were dominated by *Arundo donax*. Communities dominated in the terraces were dominated by *Ziziphus spina-christi*. Communities of slopes of wadi were dominated by *Acacia melifera* and *Acacia etbaica* From Najed El El Bard data one can summarize the following:

B- Najed El Bard

Communities of the wadi bed were dominated by *Ziziphus spina-ch*risti .Communities of the terraces of wadi were dominated by *Acacia asak*. Communities of the low slopes of wadi were dominated by *Acacia etbaica*.

Communities of modrate slope of wadi were dominated by *Acacia melifera*. Communites of high and steep slopes were dominated by *Euphorbia cactus* and *Commiphora habessinica.*, while communities of plateau of mountain were dominated by *Ormocarpum dhofarense* and Kleinia odora.

El Gabal El AkhaderEl Gabal El Akhader

From El Gabal El Akhader data one summarize the following:

Communities presentin low slopes were dominated by *Ormocarpum dhofarense*. Communities at modrate slopes and plateau of mountain were dominated with *Euphorbia inarticulate*. Communities in high slopes *were dominated by Cynodon dactylon*. And communities of plateau of mountain dominated dominated by *Ormocarpum dhofarense* and *Kleinia odora*(Table 2 and plates 1,2 and 3).

able (2) Communities types of the study area (Al Ta'akr mountain sites from 1 to 8, Wadi El Ganat site
from 9 to 14 , Najed El Bard sites from 15 to 24 and El Gabal El Akhader sites from 25 to 29) .

Site	Habitat	Dominant	Co Dominant
No.			
1	Moderate slope	Rosa abyssinica	Acanthus arboreus
2	Moderate steep slope	Rosa abyssinica	Acanthus arboreus
3	high steep slope	Hypericum revolutum	Rosa abyssinica
4	High danger slope	Hypericum revolutum	Pennisetum villosum
5	Very high slope	Hypericum revolutum	Pennisetum villosum
6	Very high slope	Hypericum revolutum	Rosa abyssinica
7	Near plateau of mountain	Rosa abyssinica	Emex spinosa
8	Plateau of mountain	Pennisetum villosum	Rosa abyssinica
9	Wadi terrace	Ziziphus spina-christi	Acacia melifera
10	Terrace and low slope of mountain	Acacia melifera	Hibiscus deflersii
11	Moderate slope	Acacia etbaica	Cissus rotundifolia
12	Steep slope and terrace	Acacia etbaica	Pennisetum villosum
13	Wadi bed	Arundo donax	Ceratonia siliqua

	3	S

MAREI, A. HAMED

14	slope	Acacia melifera	Acanthus arboreus
15	Terrace	Acacia asak	Commiphora habessinica
16	High slope	Acacia etbaica	Kleinia odora
17	Plateau of mountain	Ormocarpum dhofarense	Kleinia odora
18	Very danger high slope	Euphorbia cactus	Acacia asak
19	High slope	Commiphora habessinica	Senna etalica
20	High slope	Commiphora habessinica	Acacia etbaica
21	Wadi bed	Ziziphus spina-christi	Jatropha curcas
22	Low slope	Acacia origana	Euphorbia inarticulate
23	Moderate slope of mountain	Acacia melifera	Euphorbia inarticulate
24	Plateau of mountain	Kleinia odora	Acacia melifera
25	Plateau of mountain	Euphorbia inarticulate	Cadia purpurea
26	High slope	Cynodon dactylon	Euphorbia inarticulate
27	Moderate slope	Euphorbia inarticulate	Commiphora habessinica
28	Moderate slope	Euphorbia inarticulate	Acacia melifera
29	mild slope	Ormocarpum dhofarense	Commiphora habessinica



Plate 1. Shows Hypericum revolutum community aslo Rosa abyssinica appear here as a co dominate speciesin the high slope of Al Ta'akr mountain.

Plate 2. Shows Jatropha curcas and Argemone mexicana inWadi terrace of Najed El Bard.





Plate 3.Shows Al Gabal El Akhader with high slope covered with Cynodon dactylon.

Out of the TWINSPAN classification, the 29 stands were classified into four groups after three levels of classification. Negative group including sites from 9 - 28this is large group which classified in second classification into two group negative group (group A) icluding sites of wadi El Ganat sites 16, 17 19, 20 22, 24 some exception here this group contain site 21 of Najed El Bard and Negative group (14 sites) which also classified in third level into Negative group

(Group B) including 7 sites 16.17, 19, 20 24 and site 29 of El Gabal Al Akhader Positive group (Group C) 7 sites this is mixed group which containing some sites of Najed El Bard (15, 18 and 23) as well as some sites of El Gabal Al Akhdr (25, 26, 27 and 28). Positive group (Group D) with eight stands (1 to 8) at the mountain of AlTa'akr where *Rosa abyssinica* . *Hypericum revolutum* and *Pennisetum setaceumare the dominant species table 3*.

Table 3. TWINSPAN classification of 29 sites showing different groups of the study area

11111211122221122222 90123416790249583567812345678

12	Mir	jal	121	000
19	Oxa	cor	1	000
23	Xan	str	2231	001
27	Sol	inc	12-34111	001
35	Ziz	spi	745-53911	001
36	Aca	mel	6995789-5-7	001
37	Aga	sis	11-2	001
38	Fla	tri	22-2-2	001
40	Cer	sil	3262	001
41	Abu	fru	2	001
42	Arg	mex	3	001
43	Wit	som	1	001
44	Нур	for	2	001
45	Alt	pun	1	001
47	Hib	def	-7-3222	001
48	Bel	cil	-955-32-2	001
49	Cis	qua	4222	001
50	Cis	rot	7322-23	001
51	Aer	jav	21	001
52	Hib	vit	521	001
53	Aca	etb	989966	001
54	Ade	obe	312	001
55	Jat	cur	355-8	001
56	Alo	ine	21	001
57	Opu	fic	2-343	001

9

MAREI, A. HAMED

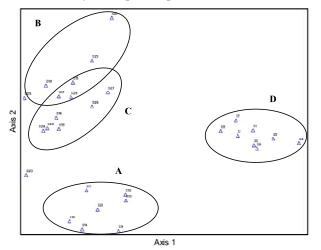
			MARLI, A. HAMLD	
58	Lan	cam	21	001
59	Bar	tri		001
60	Dod	vis	2	001
61	Fic	sal	1	001
62		pop	2	001
63	Kan	lan	222	001
65	Dat	ino	1	001
80	Com		444	001
			22	001
90	Com	-		
98	Ama	liv		001
99	Bar	bi	2	001
101	Aru	don	9	001
102	Cad	far	5	001
103	Ind	spi	2	001
110	Men	pip	2	001
11	Eup	hir	1	010
13	Rue	pat	25-4343-33533-41-1	010
39	Sen	ita	222255-2-23	010
64	Eup	ina	12237-89	010
66	Aca	asa	573	010
67	Com		9-6962-2263	010
68	Kle	odo	8843-89334-2	010
69	Ind	spi	33-3222	010
70		-	4387-4	
	Eup	cac		010
71	Tag	mim	21-3	010
72	Tri	ter	22	010
73	Car	cic	212-31	010
74	Orm	dho	59-7-49-4-315-12	010
75	Jus	fla	3643433543	010
76	Сур	rot	22	010
77	Kle	ant	6	010
78	Sed		2	010
79	Com		11	010
81	Eup	amm	99	010
82	Cad		75-8	010
83	Cau Che	pur mur	232	010
			223	
84	Jas	gra		010
85	Och		22	010
100	Aca	ori	349	010
104	Ind	hoc	223	010
106	Hel	eur	11	010
111	Cer	rup	2	010
18	Sol	gla	12-	011
93	Ple	bar	133321-322-2	011
95	Men	lon	-24-	011
105	San	ehr	4-	011
20	Cyn	dac	39	100
1	Ros	aby	98555668	101
2	Aca	arb	4832-	101
3	Нур	qua	359999	101
5	Thy	lae	2456-252	101
6	Res	sph	221-42	101
7			2-123-	
	Eme	-	1-1221	101
8	Ech	-		101
9	Tri	aff	12	101
10	Ana	arv	1-1	101
14	Cen	max	1-13-	101
21	Psi	pun	22331	101
22	Sca	col	3-2232	101
26	Cen	pse	1	101
28	Hol	arz	22	101
29	Tec	gem	22	101
		-		

PLANT COMMUNITIES OF AL TA'AKR MOUNTAIN AND EL SOHOL AREAS,IBB 11

		INTIL'S	OF AL TA AKK MOUNTAIN AND LE SOHOL AKLA	.5,100
30	Spo	rub	2	101
31	Fer	com	1131	101
32	Kic	sca	12 -	101
34	Fun	sp	23242	101
86	Adi	cap	11	101
87	Kni	sum	2-1343	101
88	Cay	hfx	22	101
89	Pie	bar	2	101
91	Sel	yem	32	101
92	Per	sal	2	101
94	Ger	biu	22	101
96	Ger	ara	22222	101
107	DOr	foe	11	101
108	Нор	sch	2 - 1	101
109	Mor	vul	11	101
4	Rum	ner	323-23	110
15	Sol	neg	11	110
16	Asp	fal	221-221	110
17	Pen	vil	62357	110
24	Ost	vai	11	110
25	Plu	dis	2212-2	110
46	Ama	gra	113-	110
97	Ipo	pur	2 -	110
33	Sen	had	1111	111
			00000000000000000000000000000000000000	

******** TWINSPAN completed ********

After TWINSPAN classification, data was analyzed by DECORANA (indirect gradient analysis). Results showed thatsites of El Sohol area (the plateau) were positively correlated to axis 2 represented by groups A, B and C .while group D was related to axes 1 including sites from 1 to 8 were located in El Taaker mountain peak were positively correlated to axes I. Ordination results were in accordance with TWINSPAN classification which is quite common in vegetation studies. Axis 1 group Dwas dominated by Rosa abyssinica . Hypericum revolutum and Pennisetum setaceum on the other hand, groups correlated to axis 2 Group A was dominated by Ziziphus spina-christi, Acacia



etbica, Acacia milefera, and Arundo donxia, Group B was dominated by Acacia etibca . Acacia origana, Ormocarpum dhofarense, Commiphora habessinica, Euphorbia inarticulate and Kleiniaodora, and Group C was dominated by Acacia asak, Euphorbia cactus, Cadia purpurea, Acacia melifera, Cynodon dactylon, and Euphorbia inarticulate. Group D was related to axes 1 including sites from 1 to 8 which representing AlTa'akrmountain peak were positively correlated to axes1. Soil parameters correlation to axis 1 and 2 were also examined. Moisture content, Na+, Ca++, and organic carbon were positively correlated to axis 1, while pH, Cl-, Co3--, K+, Mg++ were positively correlated to axis 2. (Fig1).

Fig. 1. DCA ordination diagram for the vegetation groups of the 29 stands in El Sohol area and Al Ta'akr mountain on axes 1 and 2. In order to investigate the most significant factors affecting the grouping of the 29 stands, ANOVA (Analysis of Variance) was used to detect such factors. Soil moisture content andcalcium content were the most significant factors in determining different ecological groups with P value = 000, followed by chlorides with P value = 0.003 and organic carbon with P value = 0.014. (Table 3).

Soil	TWINSPAN Group				
variable	А	В	С	D	P value
pН	7.5 ± 0.47	7.12 ± 0.17	7.12 ± 0.25	7.27 ± 0.95	0.594
EC	0.46 ± 0.26	0.26 ± 0.08	0.41 ± 0.31	0.35 ± 0.10	0.369
Cl	0.57 ± 0.49	0.10 ± 0.06	0.11 ± 0.07	0.10 ± 0.03	0.003
Mg	1.85 ± 1.31	1.48 ± 0.62	1.37 ± 0.45	1.51 ± 0.35	0.685
Са	0.67 ± 0.21	0.42 ± 0.29	0.44 ± 0.14	1.07 ± 0.32	0.000
НСО3	$109. \pm 45.7$	$104. \pm 33.1$	97.6 ± 72.5	136. ± 131.	0.805
Carbonate	2.84 ± 0.51	1.34 ± 0.91	2.71 ± 0.73	3.98 ± 0.50	1.491
Organic Carbon	2.75 ± 0.58	2.76 ± 0.70	3.67 ± 0.69	2.01 ± 1.30	0.014
Moisture Content	16.3 ± 6.57	12.3 ± 4.32	9.80 ± 4.14	4.31 ± 3.32	0.000

Table 3. Standard deviation (S. D.), Mean values and ANOVA P values of the soil variables in the studied sites.

DISCUSSION

The governorate of Ibbis named the Governorate of the Green Brigade and the reason for this is the dense vegetation cover on the mountains and the valleys .the climate of Ibb throughout the year, temperature is confined to between 27 to 33°C conditions suitable for growth as well as the high summer rainfall rate during the month of March to September makes the environmental conditions good for this dense vegetative growth

A total of 111 species belonging to 51 families were recorded in 29 sites of the studied area .Family Asteraceae was the most abundant family comprising 12 species followed by Acanthaceae , Euphorbiaceae , Lamiaceae , Mimosaceae . Moraceae and Poaceae .Marei , (2006) reported that family Asteraceae is dominant family in south Sinai wadies .

The plant life form of the studied area shows that phanerophytes are the most dominant species representing 37 %, followed by chaemophytes with 28 species representing 25 %. Therophytes with 26 species representing 23 %, cryptophytes with 13 species representing 11 % and hemicryptophytes with only 2 species representing 1.8 % of total species of the work. These result supported by Aqlan, (2008).

On the other hand , Marei , et al (2016) studied Badan Mountain in Ibb governorate and recorded 71 species representing 38 families . Asteraceae was the prevalent family with 16 species followed by Poaceae (5 species) and Lamiaceae (4 species) . Also the same authors studied life forms of species and mention that , chamaephytes was the most predominant life form with 33.8% of total species, followed by therophytes with 23.9%, Phaneropytes with 21.1%, cryptophytes with 19.7%, and hiemicryptopytes with 1.4%.

Vegetation analysis of the study area showed that the trees and shrubs of the grassy plants support it (in the mountain of Al Ta'akr). seven sites and the herb of *Pennisetum setaceum* was observed only in one site (as dominant species) at plateau of AlTa'akr mountain .

In wadi El Ganat the dominatedtrees (Ziziphus spina-christi and *Acacia etbaica*) and shrubs of *Acacia mellifera* in 5 sites, while one site was dominated by *Arundo donax* represented theherbaceous case in the wadi.

In Najed El Bard the trees and shrubs also were dominated : 5 sites with *Ziziphus spina-christi*, *Acacia etbaica*, *Acacia mellifera* and *Acaia asak*

PLANT COMMUNITIES OF AL TA'AKR MOUNTAIN AND EL SOHOL AREAS, IBB 13

the shrubs were dominated in 3 sites (*Euphorbia cactus* and *Commiphora habessinica*), one site was dominated by the undershrub*Kleinia odora* and in one site the dominance was shared with both *Acacia etbaica* (tree) and *Commiphora habessinica* (shrub). InEl Gabal El Akhdr 3 sites were dominated by shrubs (*Euphorbia cactus* and *Commiphora habessinica*), one site by undershrub (*Kleinia odora*) and one site by the herbaceous plant *Cynodon dactylon*. Also this specieswas present as co dominant in two sites in El Gabal El Akhader so the plateau and high slope of mountain attained ther green color due to the coverage by *Cynodon dactylon*.

Al-Khulaidi & Pole (1989) mentioned that in the western high mountains of Yemen (including Ibb governorate), trees, shrubs and perennial herbs are dominated at the slope of mountain, terraces and even in the wadies. Plant communities of the present work are differ from AlTa'akr mountain than El Sohol area

Community in plateau of AlTa'akrmountain dominated by *Pennisetum setaceum*, this species was recorded by Wood ,(1997)who reported that this species grow well at elevation high as 3000m of sea level in plateau of mountain.

Communities in near plateau weredominated by *Rosa abyssinica* Wood, (1997) reported that *R*. *abyssinica* is widespread on the escarpment and high plateau from 1500 to 3100 m above sea level.Al Khulidi, (2000) recorded *R*. *abyssinica* on moderate steep slope mountains and hills, between 1900-2200m. Othman and El Naggar(2015) recorded *R*. *abyssinica* at High altitude mountains elevations above 1800 m high.

and communities of moderate and high slopes and also steep slopes were dominated by *Hypericum revolutum*. Wood, (1997) recorded this species in AlTa'akrmountain and reported that it grows above 2400 m and reaches 3200 m above sea level.

Communities in wadi bed are dominated by *A*rundo donax. Wood, (1997) mention that this species is abundant along the margin of flowing wadies on the escarpment from 1500 to 1700 m. also may found at 300 m. height.

Communities of the terraces were dominated

by Ziziphus spina-christi in wadi El Ganat and Najed El Bard , Wood , (1997) reported that Z . spina-christi is found under 2500 m height of republic of Yemen and also this result is supported in the present work for all sites regarding the present of this species below 2500 height .

Communities of slopes were dominated by*A*cacia melifera in wadi El Ganat and Najed El Bard Wood, (1997) reported that *A*. meliferawas found and abundantly between 300 to 1700 m and not abundant at height more than 1900 m, Al Khulidi, (2013) recorded this species on slopes north and north east Taiz (between 1200-1500m.) here this species forming a community type at height above 2000 m.

Acacia etbaica was recorded in wadi El Ganat and Najed El Bard Wood, (1997) reported that A. etbaica is widespread between 1200 to 2300 m. Al Khulidi, (2013) recorded A. etbaica on rocky wadi at plateau (1344 m). These woodlands are found on plains, plateaus, at the bottom of mountains and onmoderate- steep slope mountains (between 1400-1800m.). Abdalluah et at.(2016) recorded A. etbaica in El Baha at the altitude ranges from 1805 to 2020 m above sea level.

Communities dominated in the terraces in wadi El Ganat *Acacia asak*Wood ,(1997) reported that *A* . *asak* is abundant on steep well-drained mountain slope between 600 to 1700 m. Abdalluah *et at.* (2016) recorded *A* . *asak* in El Baha at the altitude ranges from 1127 to 1756 m above sea level .

Communities of high and steep slopes were dominated by *Euphorbia cactus* Wood , (1997) reported that E . *cactus* is widespread between 300 to 2000 m .

Commiphora habessinica Wood ,(1997) reported that C. habessinica is widespread between 1400 to 1900 m. And communities of plateau were dominated by Ormocarpum dhofarense, wood, (1997) recorded this species in Udayn (found in Ibb governorate) at 1500 m.

Kleinia odoraWood, (1997) reported that K. odora is widespread between 600 to 2500 m. Abdalluah *et at*(2016) recorded K. odora in El Baha at the altitude ranges from 1805 to 2020 m above sea level

Communities of moderate slope and mountainplateau were dominated by *Euphorbia inarticulate* Wood, (1997) reported that *E*. *inarticulate* is widespread between 300 to 2000 m.

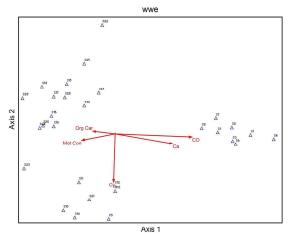
Communites in high slopes were dominated by *Cynodon dactylon* Wood ,(1997) reported that C. *dactylon* is one of the most widespread and abundant plant in Yemen occurring almost everywhere up to 2800 m. between 300 to 2000 m above sea level .

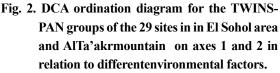
The application of TWINSPAN on the vegetation data yielded four vegetation groups, 1-Group El Sohol area with height between 1800 to 2100 m including the following groups : Group A which is dominated by Ziziphus spina-christi Acacia etbica, Acacia milefera, and Arundo donxia, Group B which is dominated by Acacia etibca . Acacia origana , Ormocarpum dhofarense, Commiphora habessinica, Euphorbia inarticulate and Kleinia odora and Group C which is dominated by Acacia asak, Euphorbia cactus, Cadia purpurea, Acacia melifera, Cynodon dactylon, and Euphorbia inarticulateas well as AlTa'akrmountain including one group (group D) with height between 2400 to 3000 m was dominated by Rosa abyssinica. Hypericum revolutum and Pennisetum setaceum. The results of Decorana and through the drawing sites of the top of AlTa'akrmountainrelated to axes 1 while the other sites are towards the direction of the axes 2 entirely and the results also showed the vast environmental difference between these groups of plants, while the other communities in Wadi El Ganat, El Gabal El Akhader and Najed El Bard to axes 2.

The results of analysis of variance showed that soil content of carbonate, calcium, moisture content and chlorides gave very high differences between the different groups, while the organic carbon content showed significant differences less than the previous elements, while PH , EC and HCO3 showed no significant differences Fig.2

TheseResults were supported by Abd EL-Ghani & Marie (2006).

Carbonate and organic carbon showed significant differences between groups while supporting these results





Elevation play an important role in determine vegetation type, vegetation of AlTa'akrmountain (about 3000m above sea level) differ from El Sohol area (1800 to 2100 m above sea level) these area are near to each other being in the same governorate (Ibb governorate) but were different in vegetation characteristics and floristic composition of plants and communities.So, elevation is one of the factors determining phytogeographical regions and its communities in mountains, these results are in accordance with Lorphelin (1986) and Drever & Zobrist (1992).,

RECOMMENDATION

This study, which was conducted on some plant communities in the province of Ibb.

1 - To strengthen the use of modern programs TWINSPAN and DECORANA to facilitate understanding of the relationship between plant species and the environment.

2. In the future, GISGeographic Information Systems (GIS) will be used to make accurate geographical maps and plant communities.

3- To limit and preserve plant species used in folk medicine, especially rare and threatened species.

4- Announcing the governorate of Ibb as anatural concerned area reserve in the future.

ACKNOWLEDGMENT

Thanks and appreciation to Mr. Esam Aqlan, assistant lecturer, Department of Biology, Fac-

PLANT COMMUNITIES OF AL TA'AKR MOUNTAIN AND EL SOHOL AREAS,IBB 15

ulty of Science, University of Ibb, for providing assistance in field trips during this study.

REFERENCES

- Abd El-Ghani, M. M.and Marie, A. H. (2006).Vegetation association of the endangered Randonia africana Coss. and its soil characteristics in an arid desert ecosystem of western Egypt. Acta Bot. Croat. 65 (1): 83-99.
- Abdullah, A., Al-Khulaidi, A., Akram, H. and Nageeb, A.(2016). Main vegetation types and plant species diversity along an altitudinal gradient of Al Baha region, Saudi Arabia Saudi Journal of Biological Sciences. Vol. 23, 687 – 697.
- Al-Hubaishi, Aand Mueller-Hohenstein, K. (1984). an Introduction to the Vegetation of Yemen: Ecological Basis, Floristic Composition, Human Influence. Printed By as-Druck, D 6479 Schotten, Germany.
- Al Khulaidiand Pole, S. (1989). Habitats of wild plants of the western partof the Republic of Yemen. Ministry of). Agriculture, Agriculture researchesprotection area, Republic of Yemen. (in Arabic).
- Al Khulaidi, A.A. (2000). Flora of Yemen. (a checklist). Sustainable Environmental Management Program (SEMP), YEM/97/100, sub-programm11 and AREA, Sana'a, Yemen.
- Al Khulaidi , A . A (2013). Flora of Yemen. The Sustainable Natural Resource Management Project (SNRMP II) EP A and UNDP.
- Aqlan, E. (2008) . Studies on the Flora of Ibb Governorate, Republic of Yemen. Unpublished Thesis, Sana'a University, Yemen
- Boulos, L. (1999). Flora of Egypt.Vol 1, Azollacae-Oxalidacae. Al Hadara Publishing, Cairo. 419pp.
- Boulos, L. (2000). Flora of Egypt.Volume 2.Geraniaceae-Boraginaceae. Al Hadara Publishing, Cairo. 352pp.
- Boulos, L. (2002). Flora of Egypt.Volume 3.Verbenaceae-Compositae. Al Hadara Publishing, Cairo. 373pp.
- Boulos, L. (2005). Flora of Egypt. Volume 4. Monocotyledons. Al Hadara Publishing, Cairo. 617pp.
- Boulos, L. (2009). Flora of Egypt.Checklist.Revised Annotated Edition. Al Hadara Publishing, Cairo. 410pp.
- Drever, J. I., and Zobrist, J. (1992). Chemical Weathering of Silicate Rocks as A Function of Elevation in the Southern Swiss Alps. Geochimica et Cosmochimica Acta, 56(8), 3209-3216.
- Forsskål, P. (1775). Flora Ægyptiaco-Arabica. Officina Mölleri, Hauniae.
- Jackson, M. L. (1967). Soil Chemicals Analysis.Prentice-Hall of India.Private, New Delhi, India.
- Lavranos, J. J. (1971a). Notes on the Succulent Flora of Northeast Africa and Southern Arabia, Part 1. Cact. Succ. J. (U. S.) 43 (1): 9-11.

- Lavranos, J. J. (1971b). Notes on the Succulent Flora of Northeast Africa and Southern Arabia, Part 2. Cact. Succ. J. (U. S.) 43 (2): 60-61.
- Lavranos, J. J. (1971c). Senecio Delfersii O. Schwartz; A Very Rare and Unusual Species from the Southern Yemen. Cactus Succulent J.
- Lorphelin, L. (1986). Weathering of Silt and Clay in Soils of A Toposequence in the Himalayas, Nepal. Geoderma, 39(2), 141-155.
- Marie, A.H. (2006) Floristic Composition and Vegetation Analysis of Downstream Parts of Two Wadies East of Al Qaa Plain, South Sinia. Al Azaher J. Pharm. Sci. Vol 34: 182 – 202.
- Marie , A . H. ,Elsaied, A. B and Aqlan, E.C (2016)Phytosociological studies on Mount Badan, Ibb Governorate, Yemen Republic.June , vol , 27 1 – 16 .
- Mccune, B., and M. J. Mefford.(1999). Pc-Ord for Windows Version 4.17.Multivariate Analysis of Ecological Data.Mjm Software, Glenenden Beach, Oregon, Usa.
- Miller, A.G. and Cope, T.A. (1996).Flora of the Arabian Peninsula and Socatra. (Vol. 1) Edinburgh Univ. Press. in Associ. Royal Botanic Garden.Eidenburgh, Kew, U.K.
- Othman, S. A. and El Naggar, S. M. (2015) Vegetation patterns and floristic composition of Yemen. Current Life Sciences 2015; 1 (3): 103-111.
- Piper, C. S. (1950).Soil and Plant Analysis.Univ. of Adelaide Press. Australia.
- Richards, L. A. (1954). Diagnosis and Improvement of Saline and Alkaline Soils.Usda Handbook No. 60, Washington, Dc.
- Santoso, S. (2014). Spss 22 from Essential to Expert Skills. Pt. Gramedia.
- Shukla, R. S. and Chandel, P. S. (1989).Plant Ecology and Soil Science. S. Chand & Co., New Delhi, India.
- Statistical Year Book (2001).Central Statistical Organization, Ministry of Planning and Inter. Coop, Yemen.
- Statistical Year Book (2002).Central Statistical Organization, Ministry of Planning and Inter. Coop, Yemen.
- Statistical Year Book (2003).Central Statistical Organization, Ministry of Planning and Inter. Coop, Yemen.
- Statistical Year Book (2004).Central Statistical Organization, Ministry of Planning and Inter. Coop, Yemen.
- Täckholm, V. (1974).Students' Flora of Egypt.Publ. Cairo Univ. Printing by Cooperative Printing Company Beirut, Pp 888.
- Ter Braak, C. J. F. (1988). Canoco A Fortran Program Or Canonical Community Ordination By (Partial) (Detrended) (Canonical) Correspondence Analysis, Principal Components Analysis and Redundancy Analysis, Version 2.1. Wageningen, Agricultural Mathematics Group.
- Wood, J. R.I (1997) A Handbook of the Yemen Flora.Royal Botanic Gardens, Kew, UK.

MAREI, A. HAMED

المجتمعات النباتية في جبل التعكر و منطقة السحول محافظة اب الجمهورية اليمنية

عبدة مرعى حامد مرعى جامعة الازهر كلية العلوم قسم النبات و الميكروبيولوجي

الملخص

يقع جبل التعكر (3000 م) جنوب مدينه اب و منطقه السحول (1800 الي 2100 م) تقع شمال المدينه و الدراسه هى مقارنه بين تلك المنطقتان و المختلفتان من الناحيه التوبغرافيه تم تسجل 111 نوع نباتى و 51 فصيله نباتيه فى 29 موقع فى منطقه الدراسه و كانت الفصيله المركبه هى الفصيله الشائعه و السائده فى منطقه الدراسه و الفصيله الاكانسيه و اللبنيه بعد ذلك و ضما 6 انواع نباتيه لكل منها ثم الفضائل الشفويه و التوتيه و النجيليه و احتوت كل فصيله منهم على 5 انواع نباتيه.

احتوى شكل الحياه Phanerophytes على 37% من الانواع المسجله ثم شكل الحياه chaemophytes احتوى على 25% من الانواع المسجله ثم شكل الحياه Therophytes احتوى على 25% من الانواع المسجله ثم شكل الحياه 1.8 من الانواع المسجلة ثم شكل الحياه Cryptophytes احتوى على 1.8% من الانواع المسجلة في 1.8% من الانواع المسجلة في من الانواع المسجلة و اخيرا شكل الحياه طي 1.8% من الانواع المسجلة في 1.8% من الانواع المسجلة في من الانواع المسجلة في 1.8% من الانواع المسجلة في 1.8% من الانواع المسجلة في 1.8% من الانواع المسجلة في 25% من الانواع المسجلة في 1.8% من الانواع المسجلة في 25% من الانواع المسجلة في 25% من الانواع المسجلة في 1.8% من الحياة المسجلة في 1.8% من الانواع المسجلة في 1.8% من الدينواع المسجلة في 1.8% من المسجلة في 1.8% من الدينواع المسجلة في 1.8% من 1.8% من 1.8% من الدينواع المسجلة في 1.8% من الدينواع المسجلة في 1.8% من الدينواع المسجلة في 1.8% من 1.8% م

موقع واحد فقط سياده Rosa abyssinica و Hypericum revolutumفى جبل التعكر وضح سياده الاشجار و الشجيرات فى مصاطب Ziziphus spina-christi و ساد نبات Arundo donax للاعشاب المعمرة فى وادى الجنات ساد نبات فى بطن الوادى فى منحدر الوادى و نباتى

وفي مصاطب الوادي ونبات Acacia asak في بطن الوادي و نبات Ziziphus spina-christi في نجد البرد ساد نبات Acacia etbaica وفي مصاطب الوادي ونبات Acacia melifera في المنحدرات قليله الارتفاع و نبات etbaica

في المنحدرات القليله الارتفاع و نبات Ormocarpum dhofarense في الجبل الاخضر ساد نبات Euphorbia inarticulate في المنحدرات العاليه للجبل وكذلك نبات في المنحدرات متوسطه الارتفاه و هضبه الجبل وكذلك نبات

تم استخدام برنامجTWINSPAN في منطقه الدراسه لتقسيم المجموعات طبقا للانواع الدليله و كذلك برنامجDECORANA لتوضيح العلاقه بينتوزيع الانواع و العوامل البيئيه المختلفه و استخدم برنامجANOVA لتوضيح عوامل التربه التي على اساسها تم تقسيم الانواع في منطقه الدراسه اظهرت عوامل المحتوى الرطوبي و نسبه الكالسيوم في التربه فروقا معنويه كبيره ثم الكلوريدات و كذلك الكربون العضوي